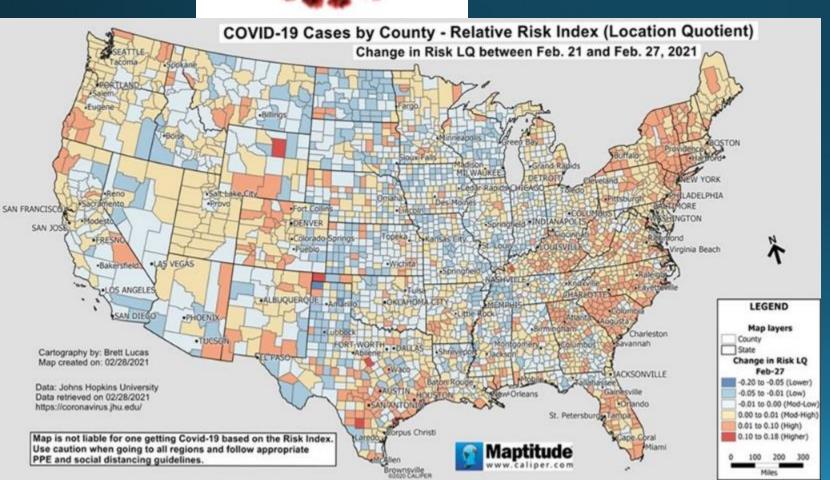


How to Map Covid-19 Data for the United States



A GIS Application in Medical/Health
Geography

Troy University
April 6, 2021

Brett Lucas - Spokane, WA

Purpose of Presentation

- Introduce the student to the Maptitude GIS software package
- Use some of the tools in Maptitude to map Covid-19
- Mapping Covid-19 at the National level based on County level data
 - The importance of having strong "Excel" skills in data cleanup and data manipulation in preparation for GIS mapping
 - The use of use of heat maps and thematic maps to show the spread of Covid-19 on a weekly basis
 - What are the limitations with the maps I have created?
- What are some other opportunities in GIS for mapping Covid-19?

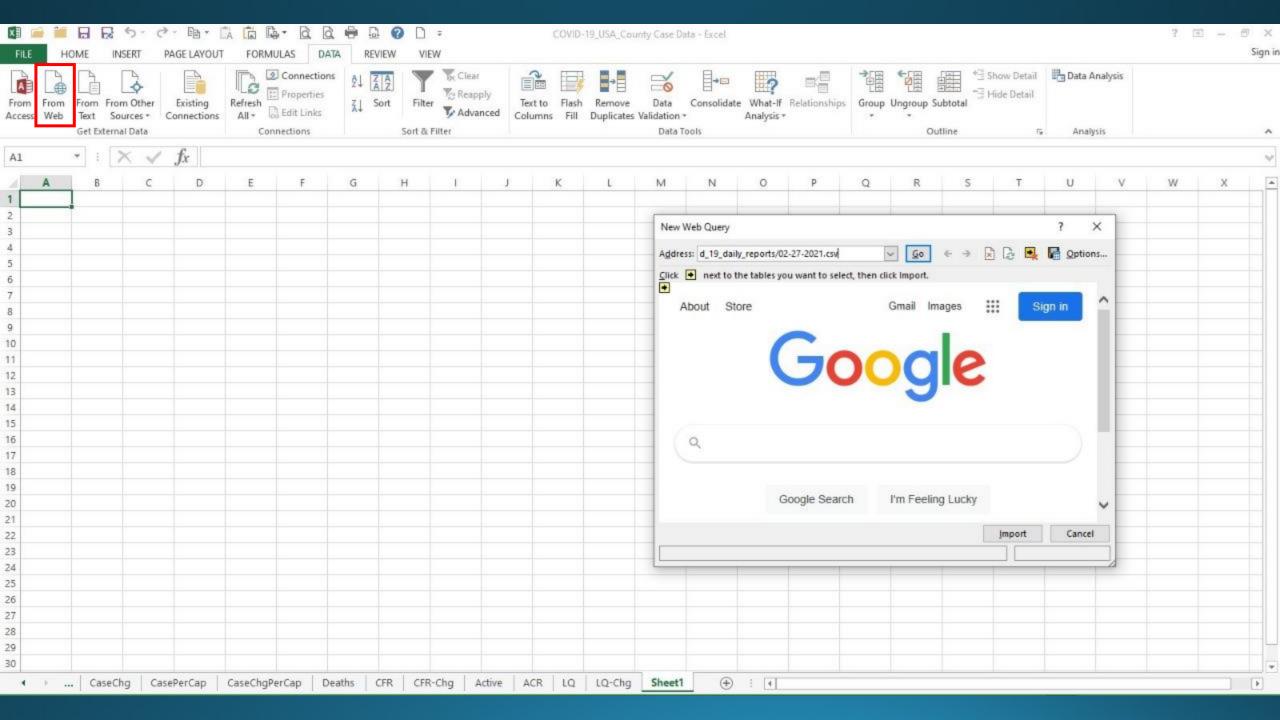
Johns Hopkins University — Covid-19 data https://github.com/CSSEGISandData/COVID-19

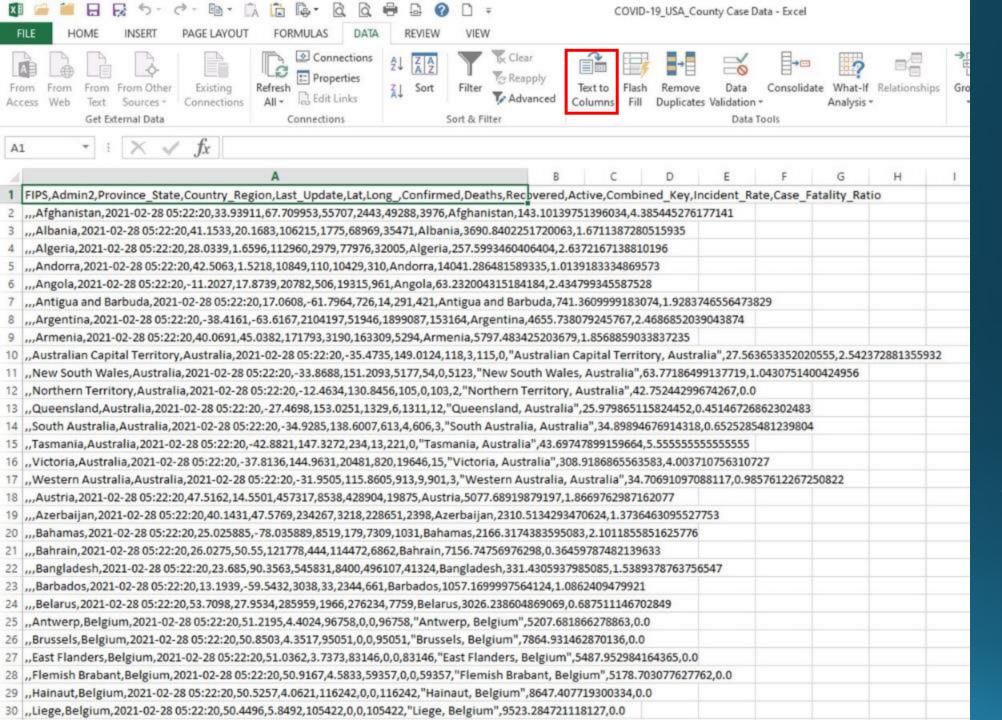
-	CSSEGISandData Merge pull request	*3737 from CSSEGISandData/patch-ri-deaths-2	d57ec7a 1 hour ago 🖰 2,761 commits
	archived_data	archived_0325	11 months ago
	csse_covid_19_data	Update readme for RI	1 hour ago
	who_covid_19_situation_reports	update who readme	6 months ago
	.gitignore	update	13 months ago
D	README.md	Update README.md	13 days ago

=	CSSEGISandData Update readme for RI		16c3c5d 1 hour ago	History
	csse_covid_19_daily_reports	Distribute RI deaths from 2020-03-27 to 2021-02-26		1 hour ago
	csse_covid_19_daily_reports_us	Distribute RI deaths from 2020-03-27 to 2021-02-26		1 hour ago
	csse_covid_19_time_series	Distribute RI deaths from 2020-03-27 to 2021-02-26		1 hour ago
٥	README.md	Update readme for RI		1 hour ago
D	UID_ISO_FIPS_LookUp_Table.csv	Update UID_ISO_FIPS_LookUp_Table.csv		5 days ago

Johns Hopkins University — Covid-19 data https://github.com/CSSEGISandData/COVID-19

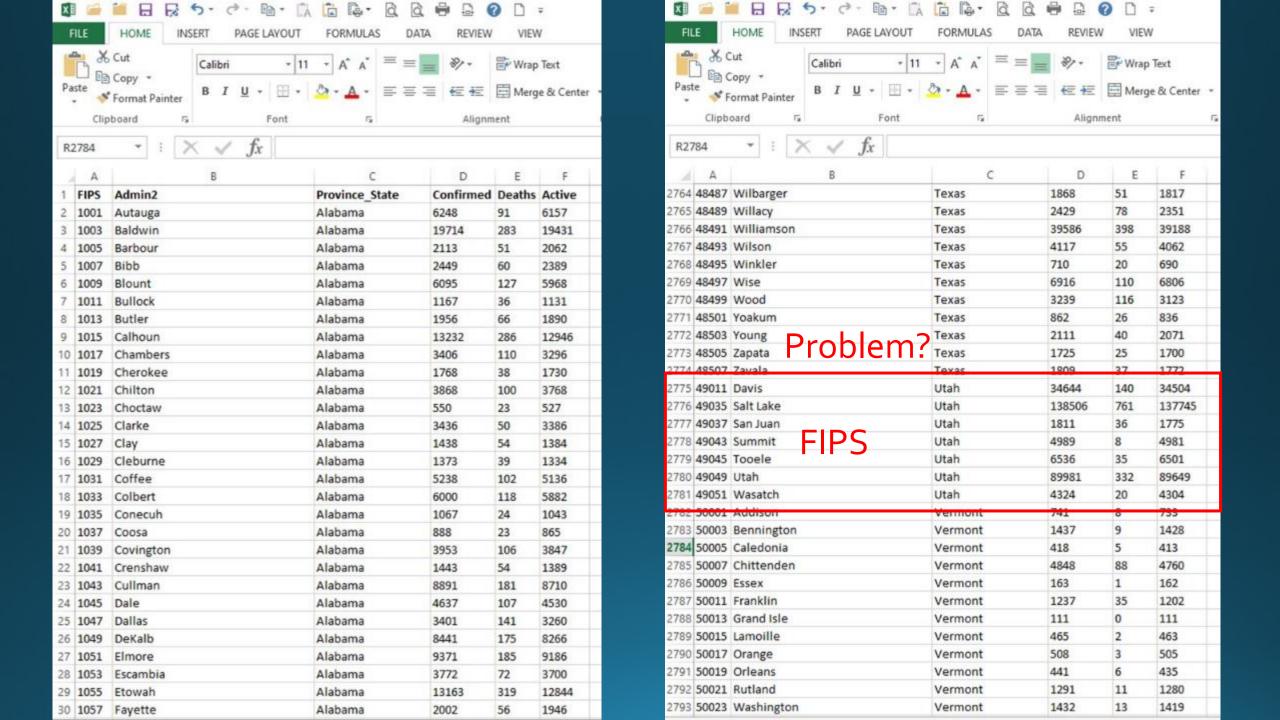
	02-27-2020.csv	Patch Thailand data from 2020-01-22 to 2021-01-10		2 months	ago				
D	02-27-2021.csv	Automated update		11 hours	ago				
D	02-28-2020.csv	Patch Lithuania data from 2020-02-28 to 2021-02-01		26 days	ago				
398	32 lines (3982 sloc) 556 KB		Raw Blame	D 0	û				
We can't make this file beautiful and searchable because it's too large.									
	FIPS,Admin2,Province_State,Country_Region,Last_Update,Lat,Long_,Confirmed,Deaths,Recovered,Active,Combined_Key,Incident_Rate,Case_Fatality_Ratio								
	,,,Afghanistan,2021-02-28 05:22:20,33.93911,67.709953,55707,2443,49288,3976,Afghanistan,143.10139751396034,4.385445276177141								
	,,,Albania,2021-02-28 05:22:20,41.1533,20.1683,106215,1775,68969,35471,Albania,3690.8402251720063,1.6711387280515935								
93	,,,Algeria,2021-02-28 05:22:20,28.0339,1.6596,112960,2979,77976,32005,Algeria,257.5993460406404,2.6372167138810196								
	,,,Andorra,2021-02-28 05:22:20,42.5063,1.5218,10849,110,10429,310,Andorra,14041.286481589335,1.0139183334869573								
	,,,Angola,2021-02-28 05:22:20,-11.2027,17.8739,20782,506,19315,961,Angola,63.232004315184184,2.434799345587528								
	,,,Antigua and Barbuda,2021-02-28 05:22:20,17.0608,-61.7964,726,14,291,421,Antigua and Barbuda,741.3609999183074,1.9283746556473829								
	,,,Argentina,2021-02-28 05:22:20,-38.4161,-63.6167,2104197,51946,1899087,153164,Argentina,4655.738079245767,2.4686852039043874								
1	,,,Armenia,2021-02-28 05:22:20,40.0691,45.0382,17	1793,3190,163309,5294,Armenia,5797.483425203679,1.8568859033837235							
1	,,Australian Capital Territory,Australia,2021-02-28 05:22:20,-35.4735,149.0124,118,3,115,0,"Australian Capital Territory, Australia",27.563653352020555,2.54237288135								
1	,, New South Wales, Australia, 2021-02-28 05:22:20, -33.8688, 151.2093, 5177, 54, 0, 5123, "New South Wales, Australia", 63.77186499137719, 1.0430751400424956								
1	,,Northern Territory,Australia,2021-02-28 05:22:20,-12.4634,130.8456,105,0,103,2,"Northern Territory, Australia",42.75244299674267,0.0								
1	,,Queensland,Australia,2021-02-28 05:22:20,-27.4698,153.0251,1329,6,1311,12,"Queensland, Australia",25.979865115824452,0.45146726862302483								
1	,,South Australia,Australia,2021-02-28 05:22:20,-	34.9285,138.6007,613,4,606,3,"South Australia, Australia",34.89894676914318,0.65252	85481239804						

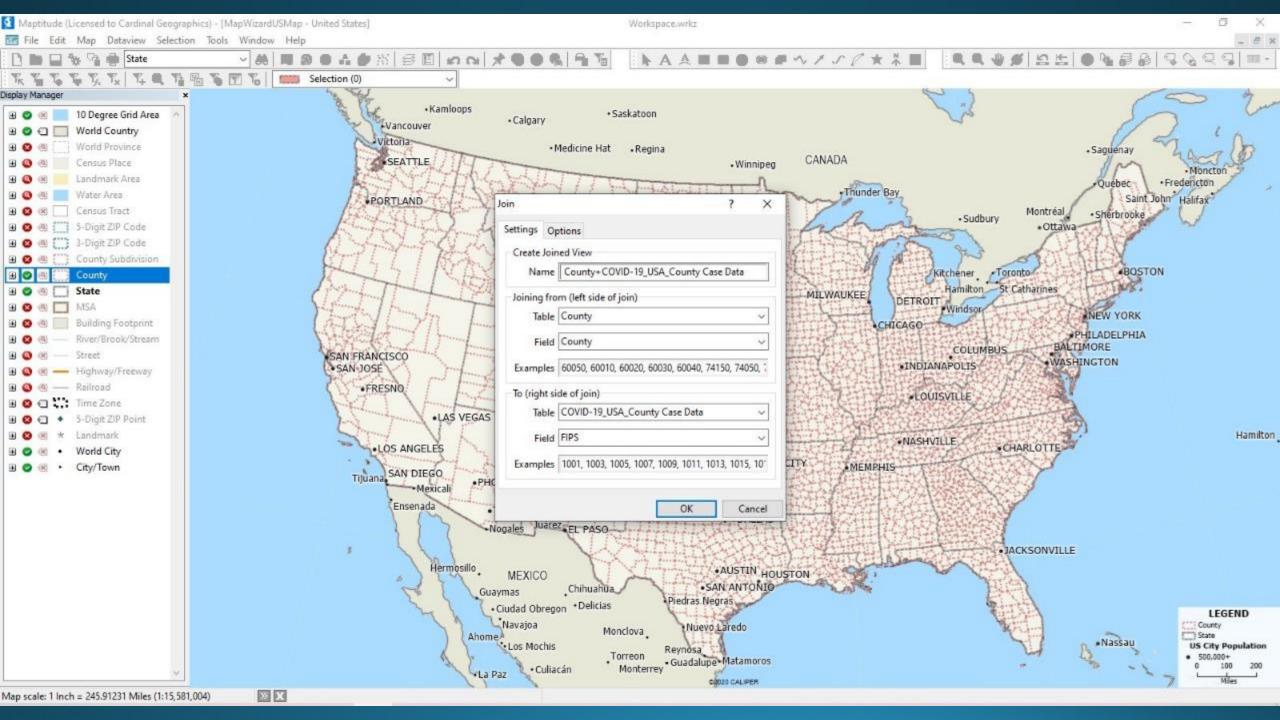


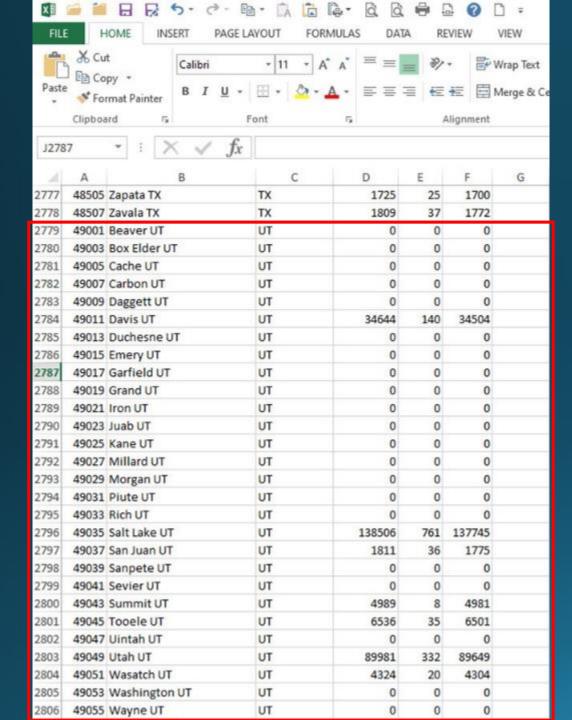


Use "Text to Columns" to get the data separated out

Sort left column by "FIPS" code to delete non "US" and "US territory" data





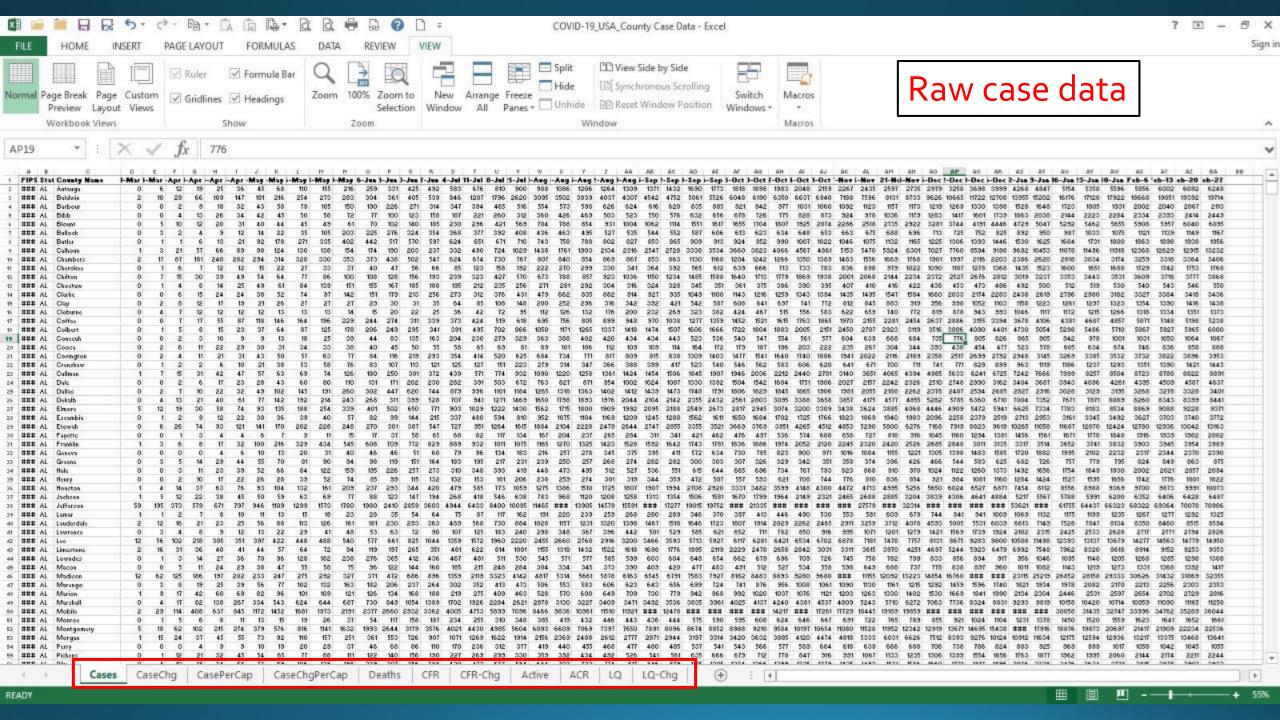


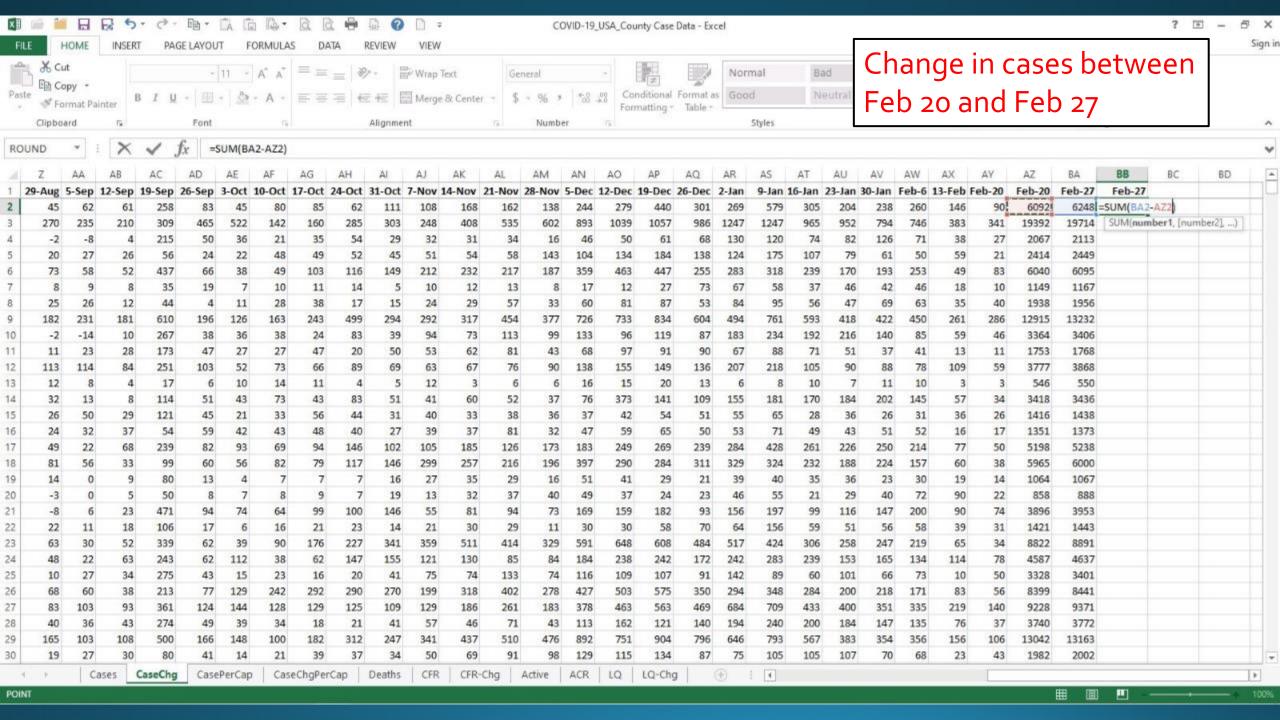
Once the "Data Join" is completed in Maptitude, export the table with the data join back out as an Excel Spreadsheet

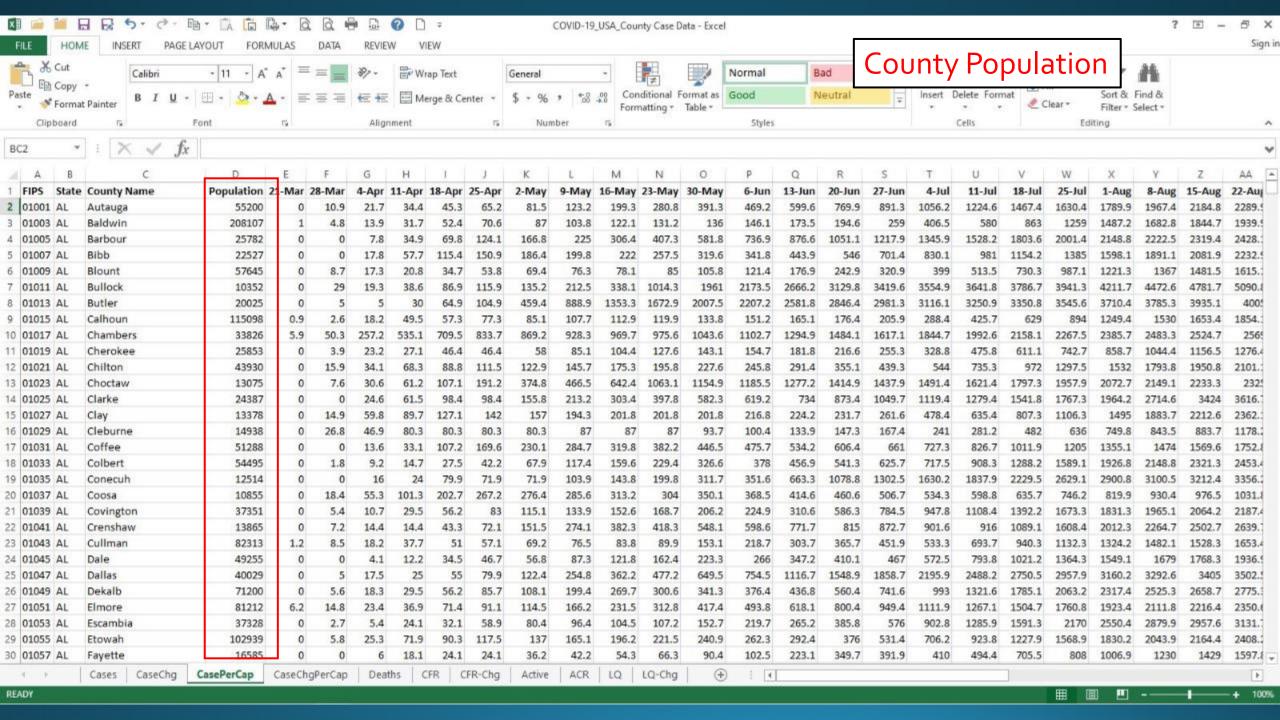
Remove any extemporaneous rows

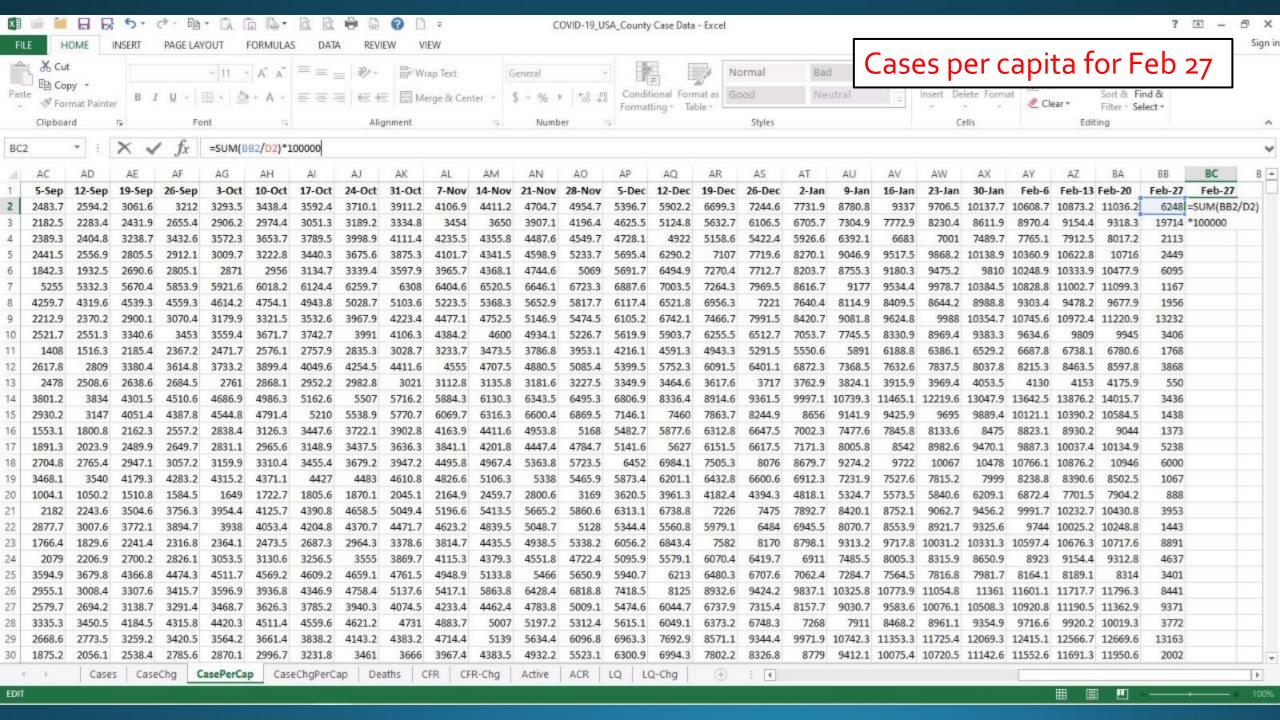
The new spreadsheet now shows a "zero" for counties without cases

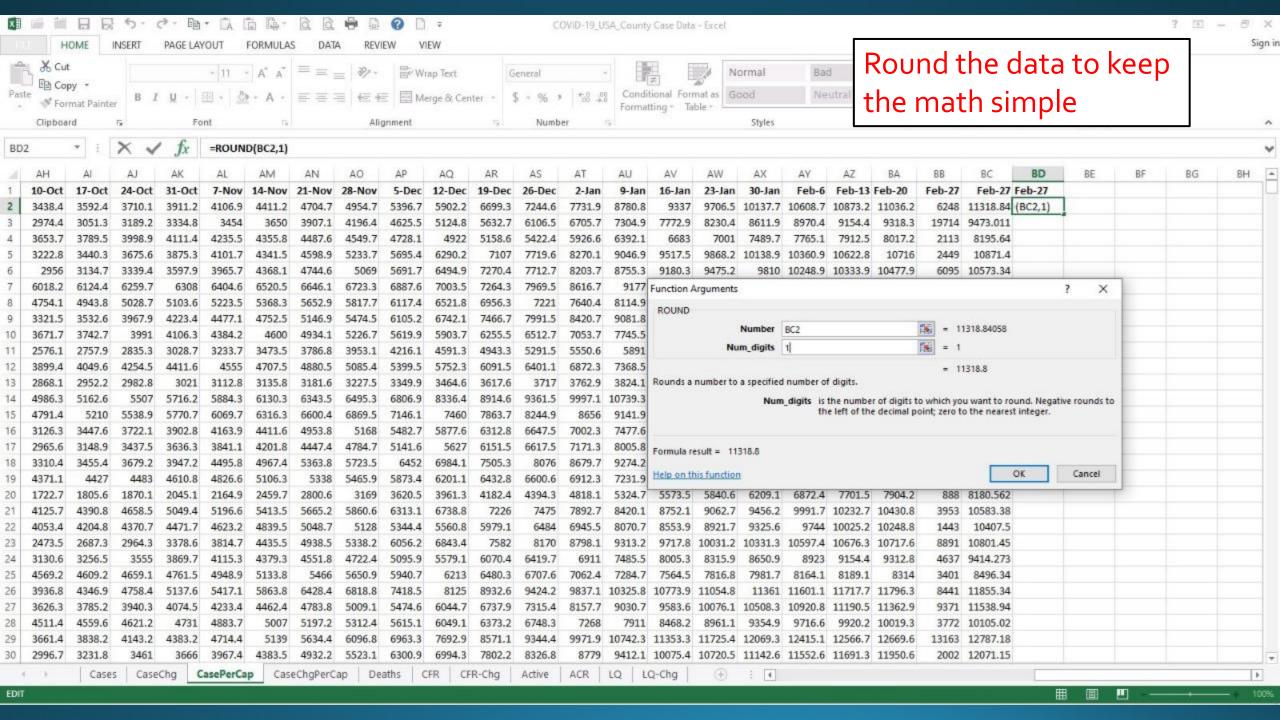
Next we will bring in the requisite columns into our master spreadsheet, and do some map to get the data ready for mapping

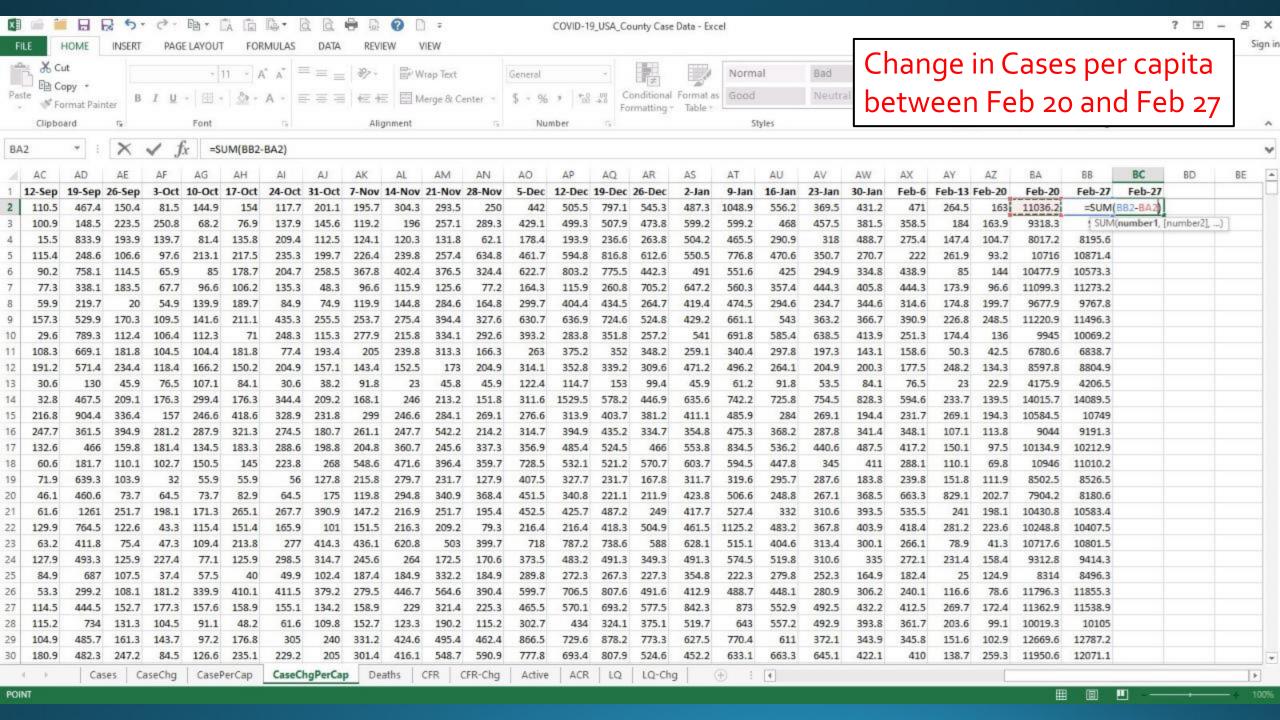


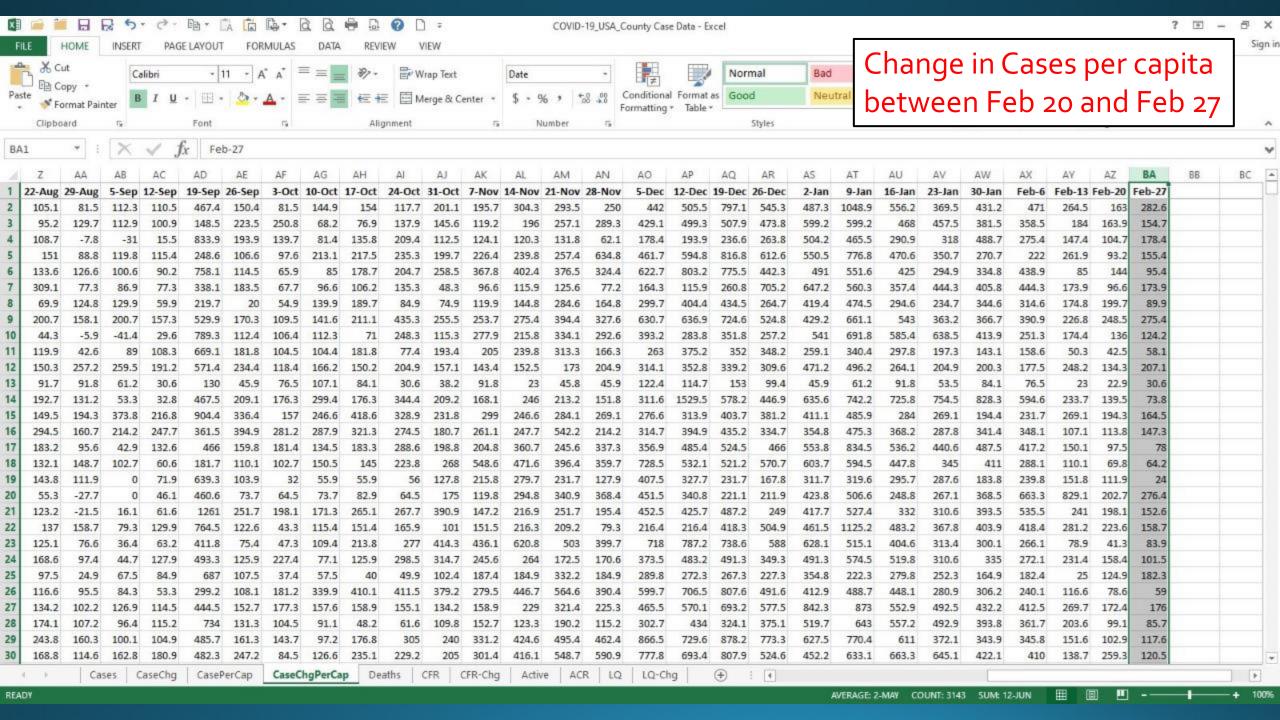


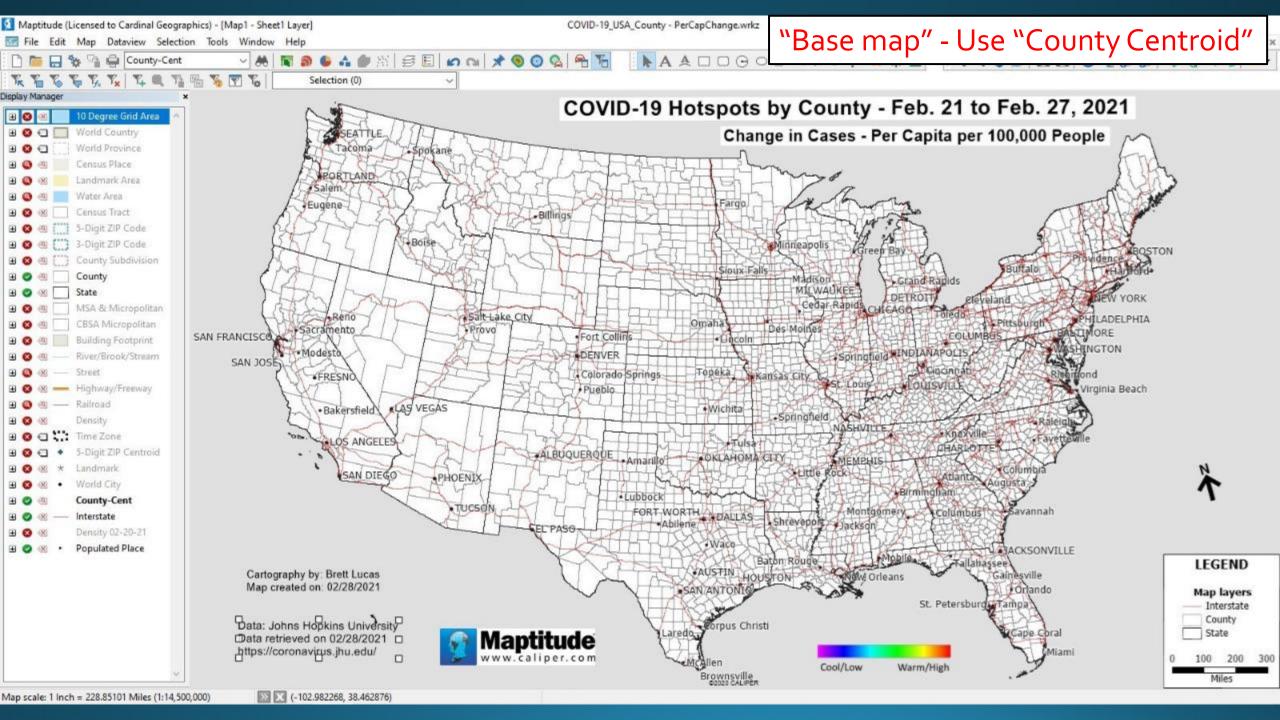


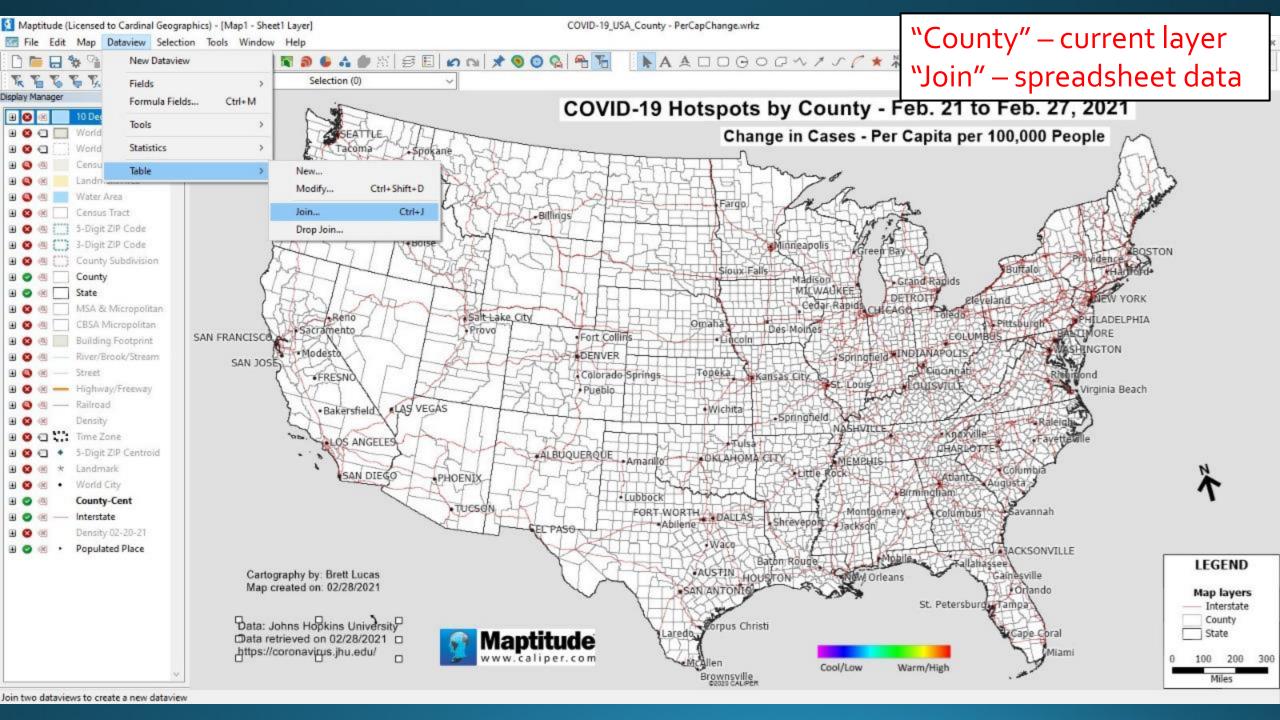


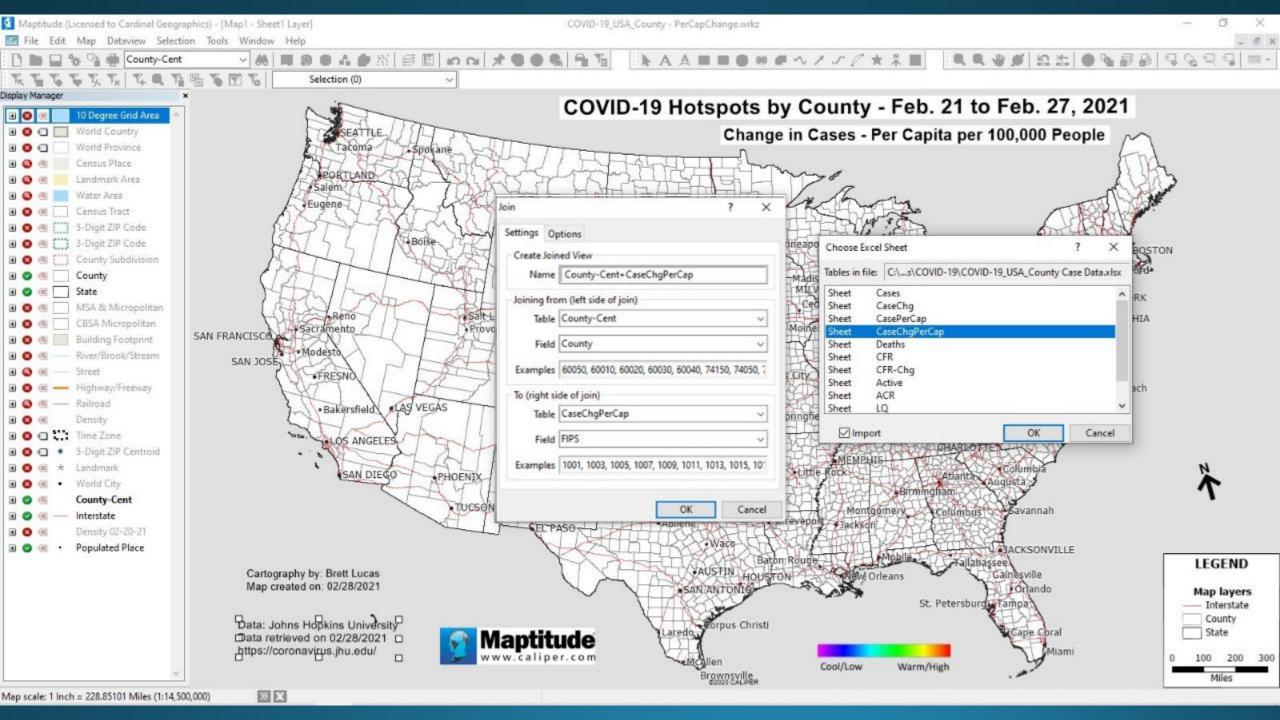


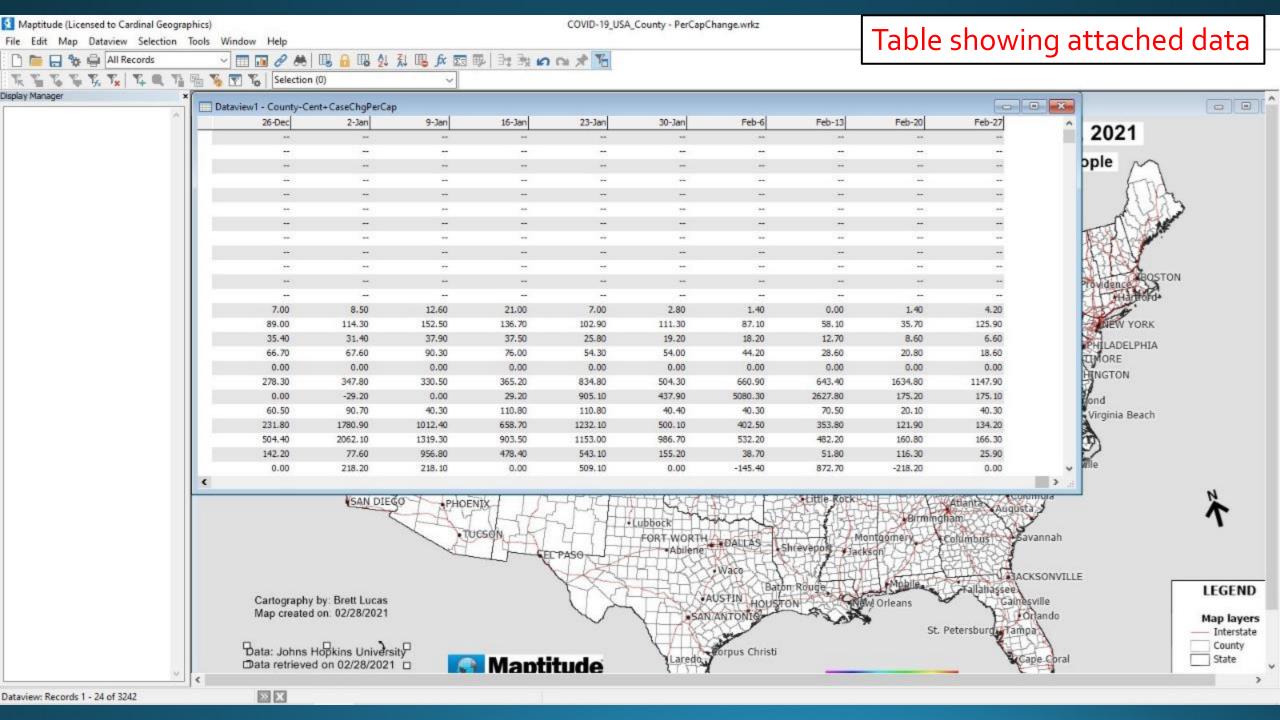


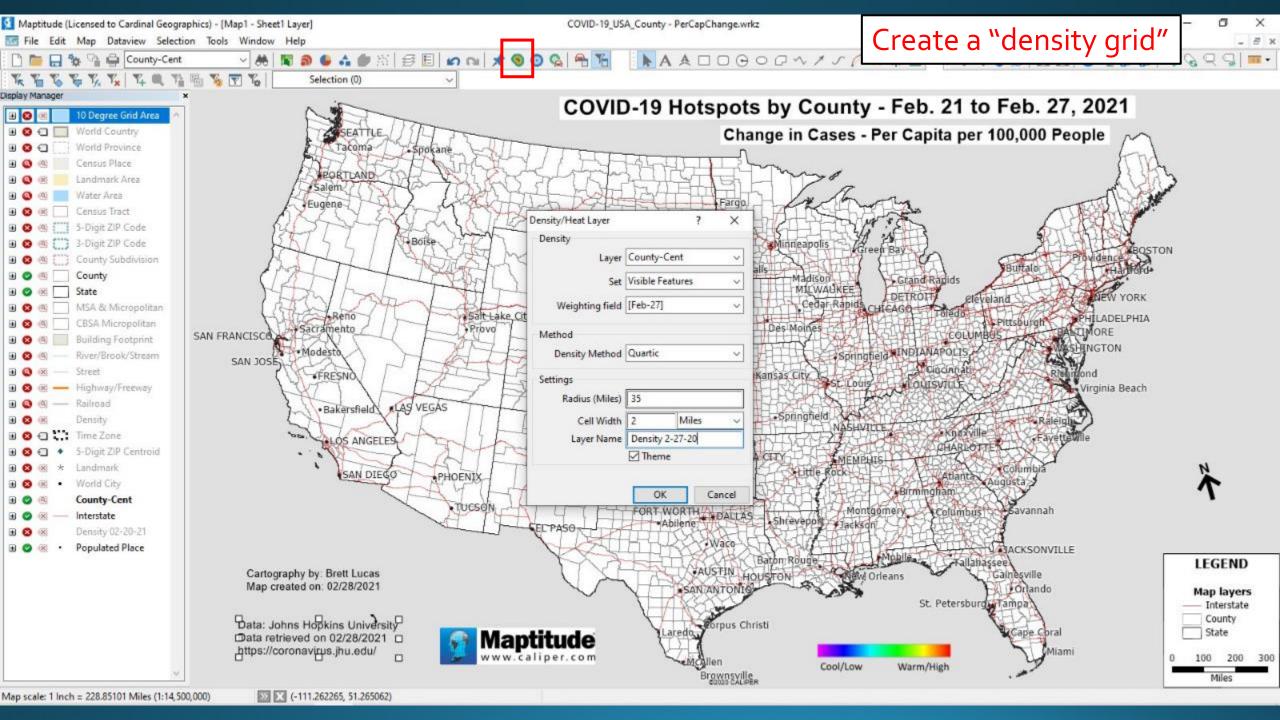


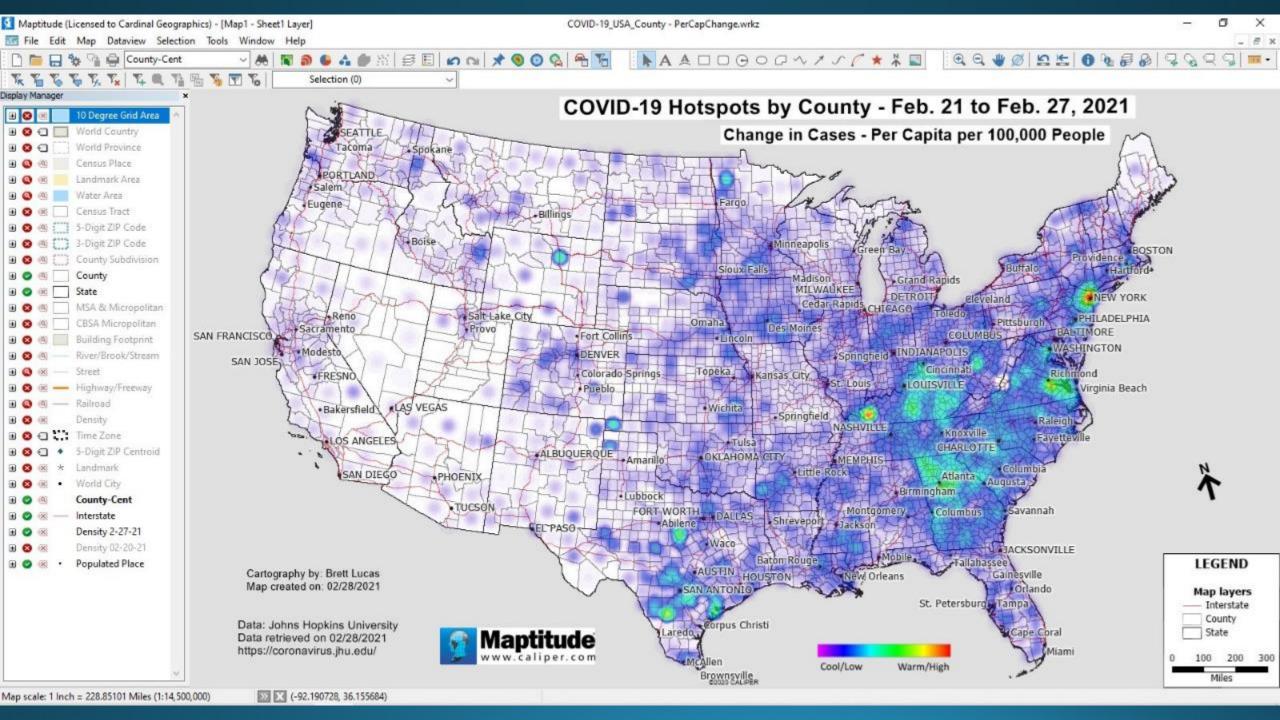


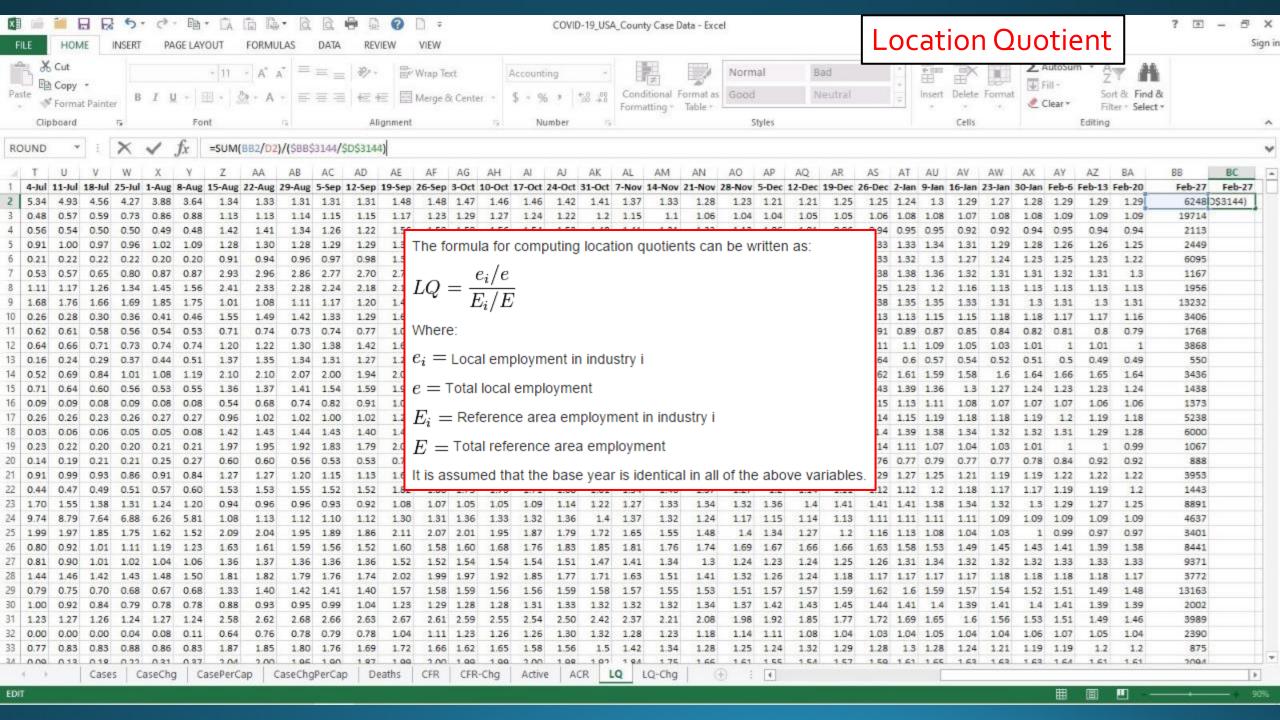


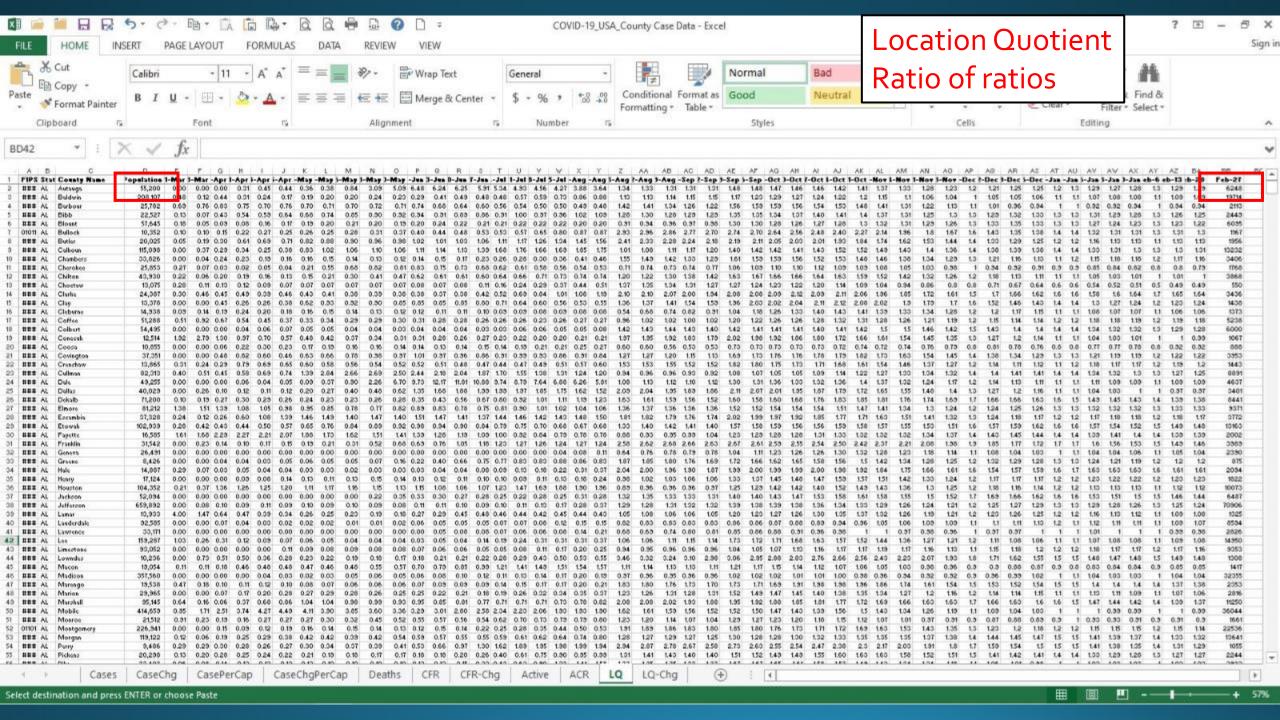


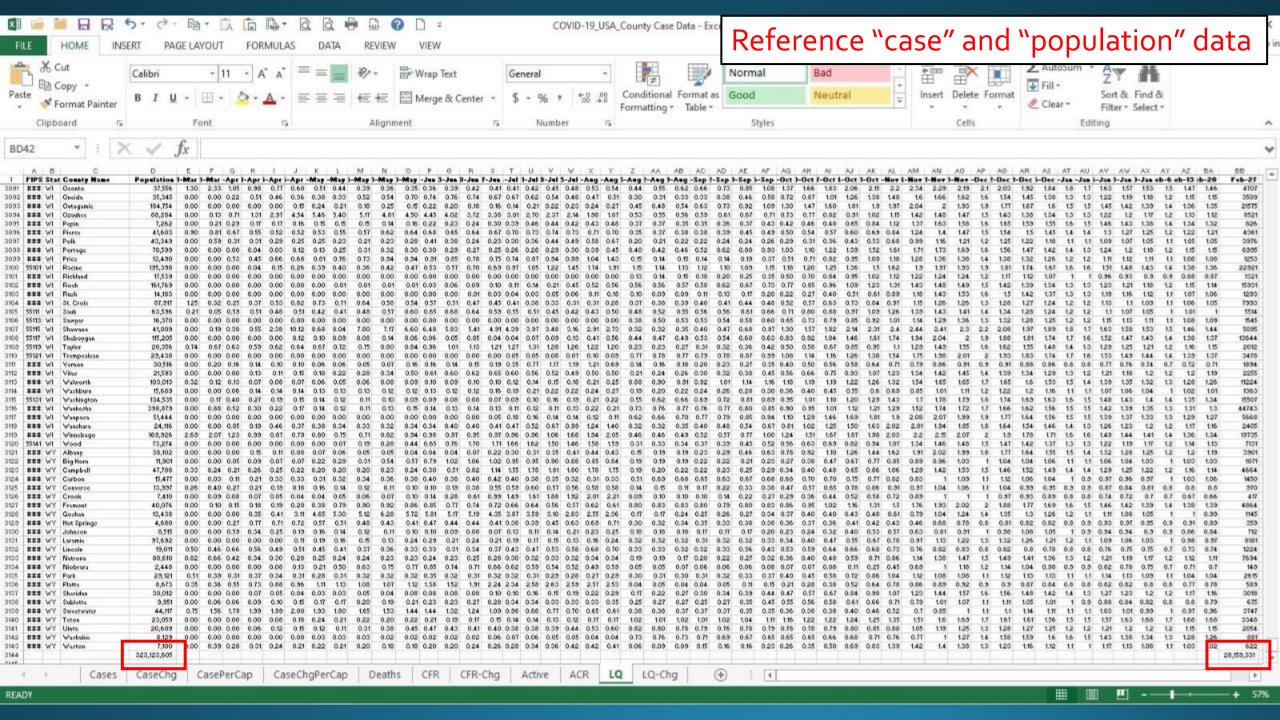


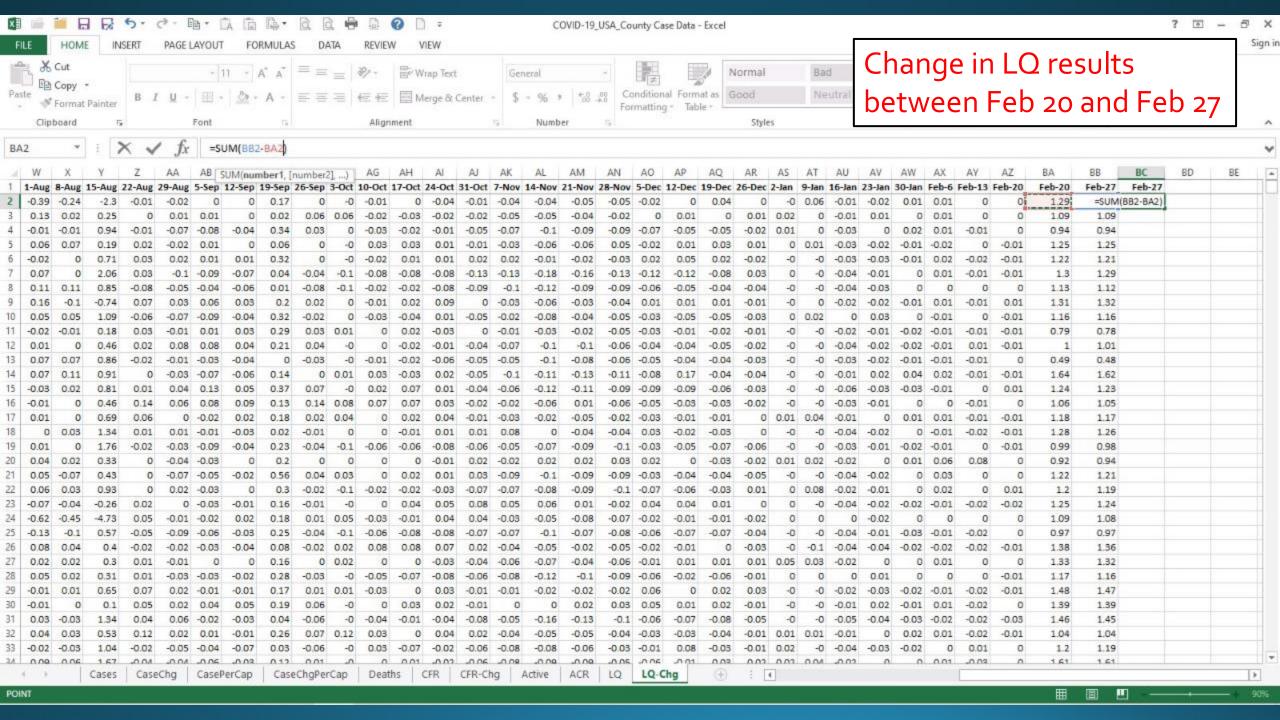


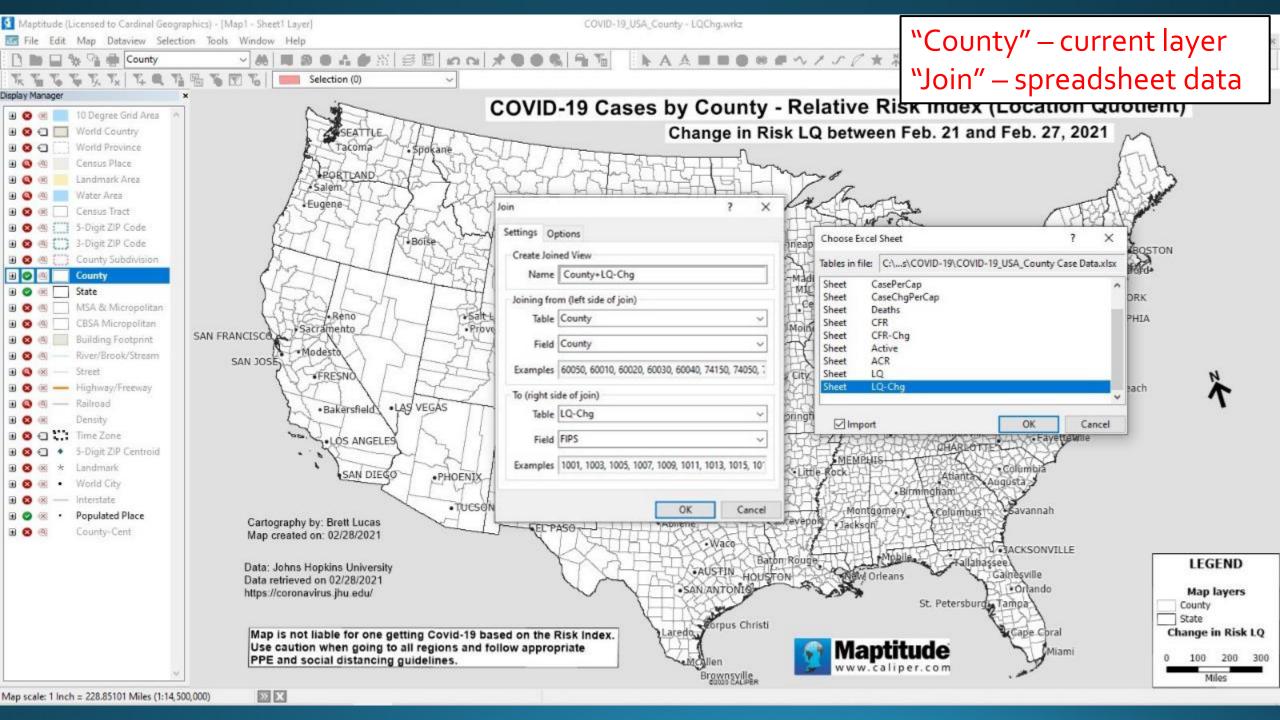


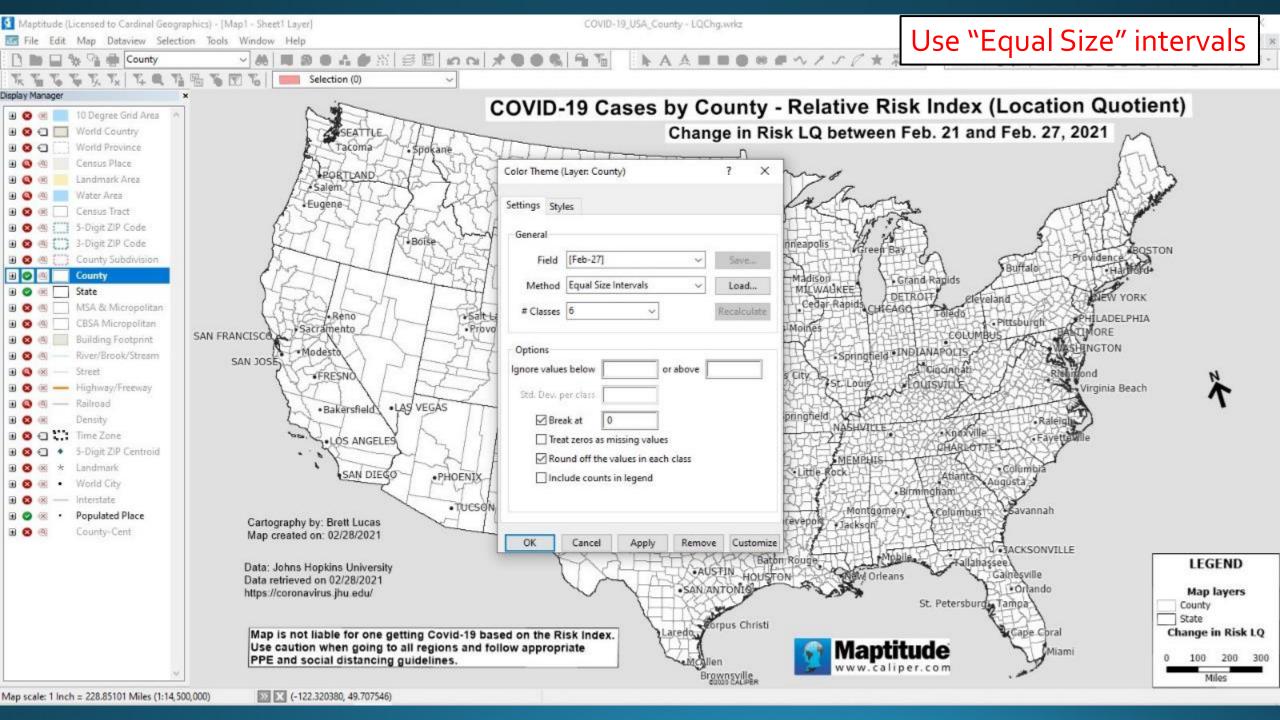


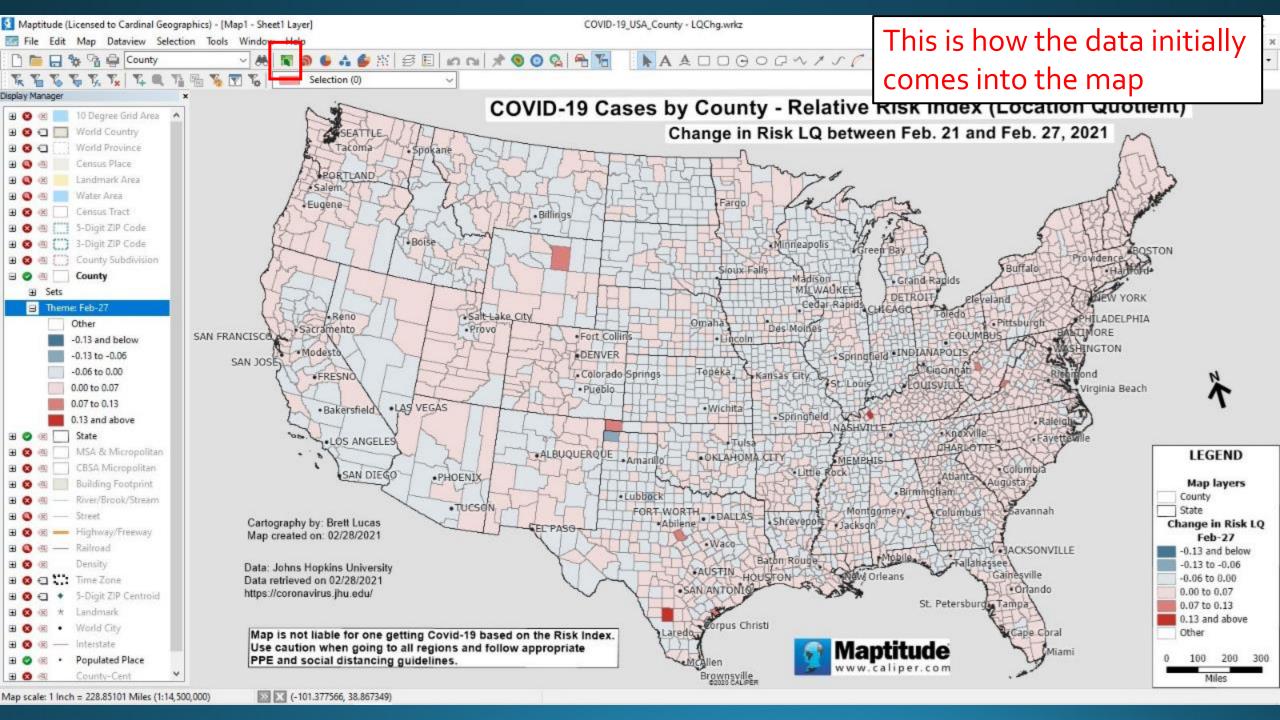


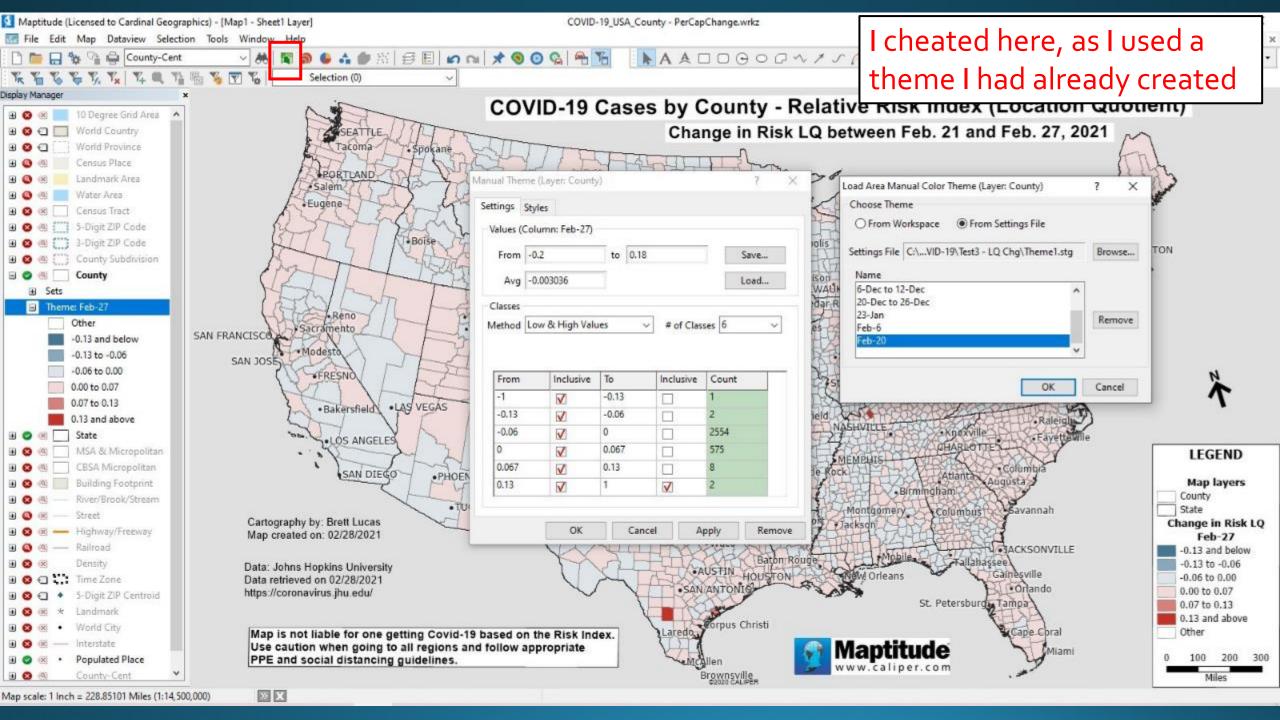


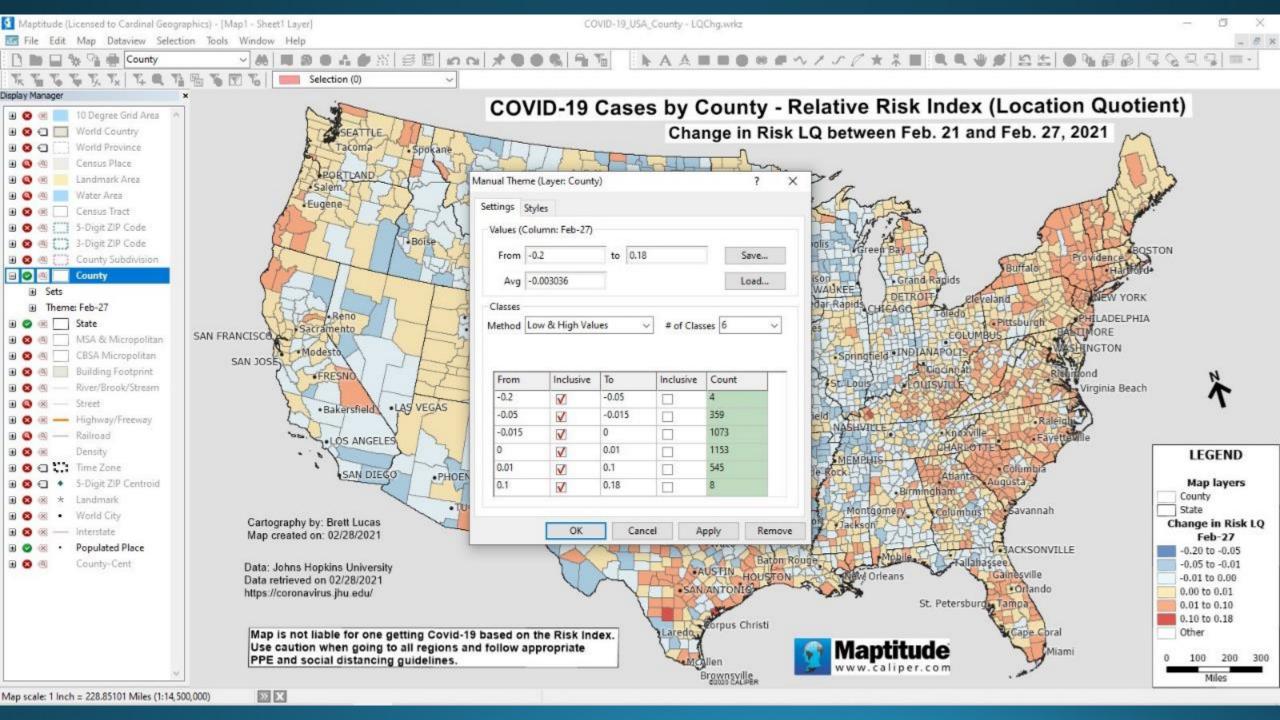


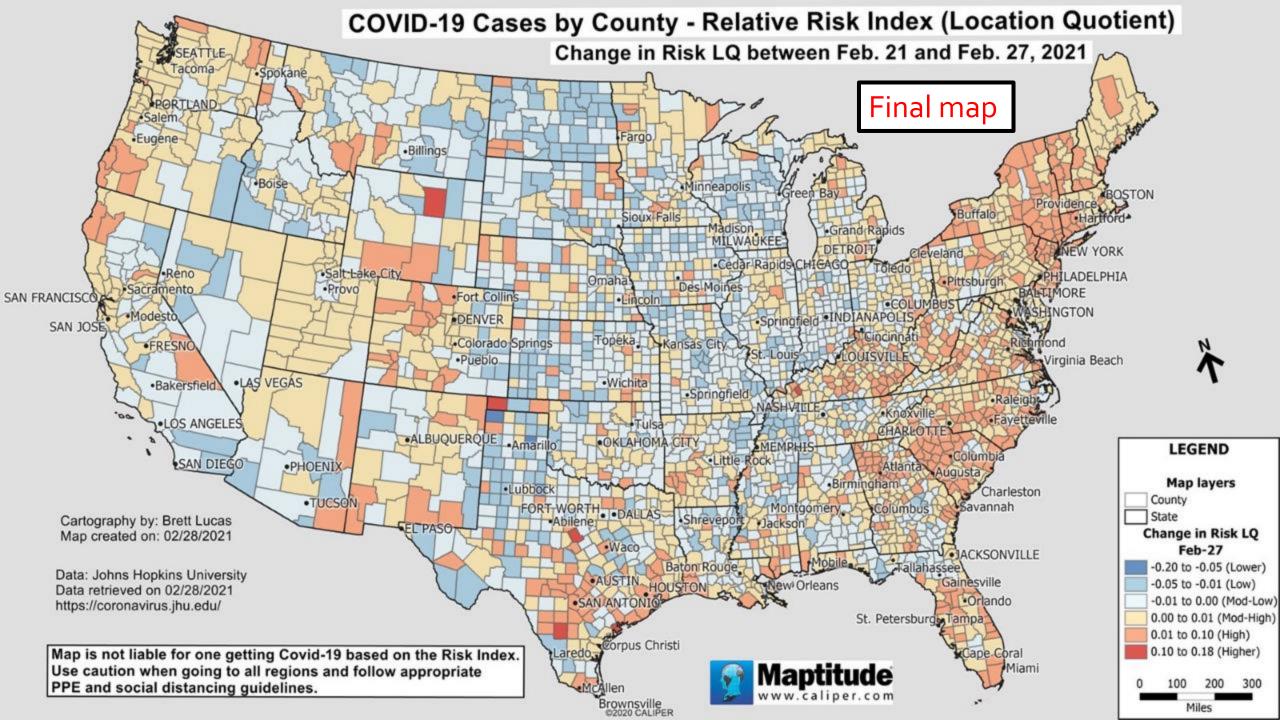


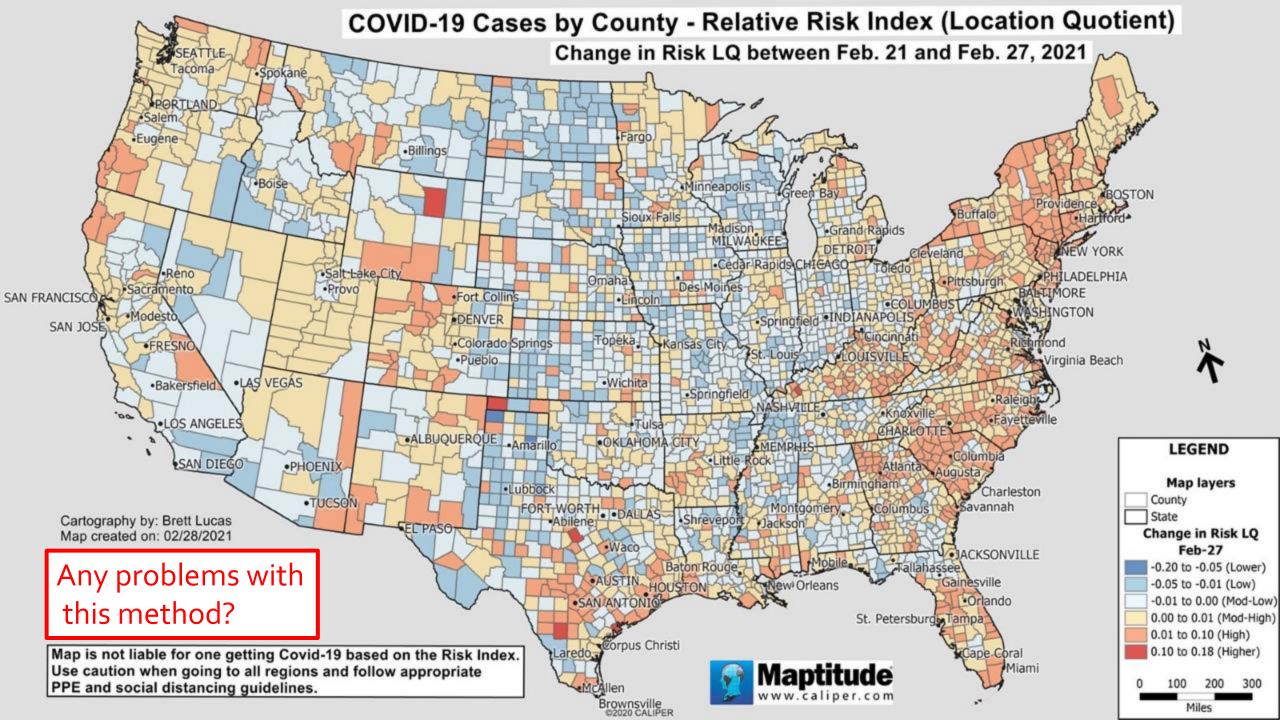












- Any questions?
- Maptitude: https://www.caliper.com/maptovu.htm
 - Free student license!! Use your .edu email address to make the request
- My contact email: <u>brett.lucas@yahoo.com</u>

